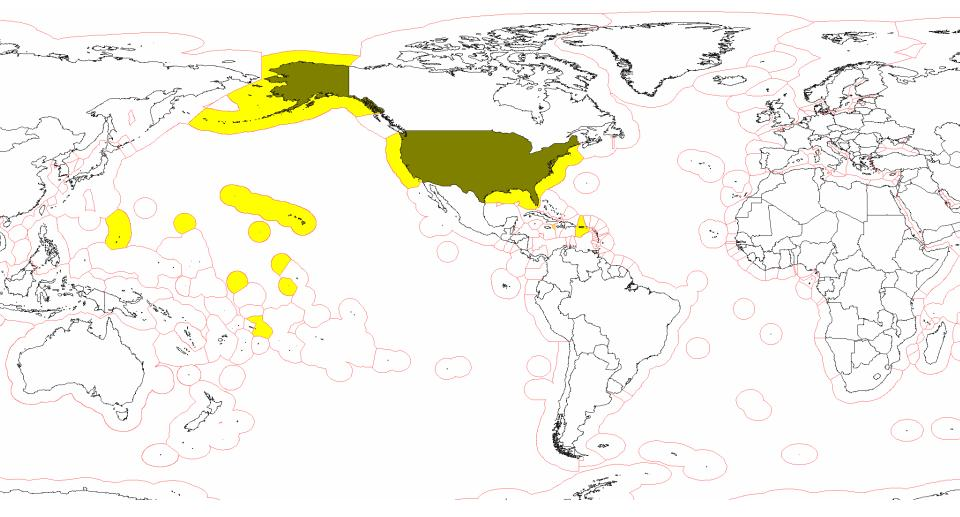
## Activities in the EEZs and the East Asian Situation

#### ありがとうこざいます。

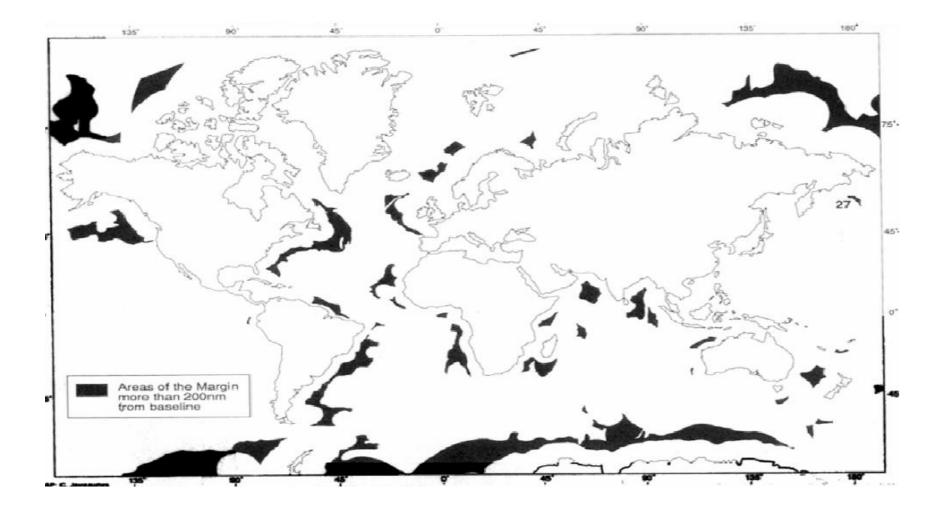
CDR James Kraska, JAGC, USN Howard S. Levie Chair of Operational Law, U.S. Naval War College and Guest Investigator, Woods Hole Oceanographic Institution

State	Area of 200-mile zone (sq.n.m)
USA	2,831,400
France	2,083,400
Indonesia	1,577,33
New Zealand	1,409,500
Australia	1,310,900
Russia	1,309,500
Japan	1,126,000
Brazil	924,000
Canada	857,000
Mexico	831,500
Kiribati	770,000
Papua New Guinea	690,000
Chile	667,300
Norway	590,500
India	587,600
Total all States	37,745,000

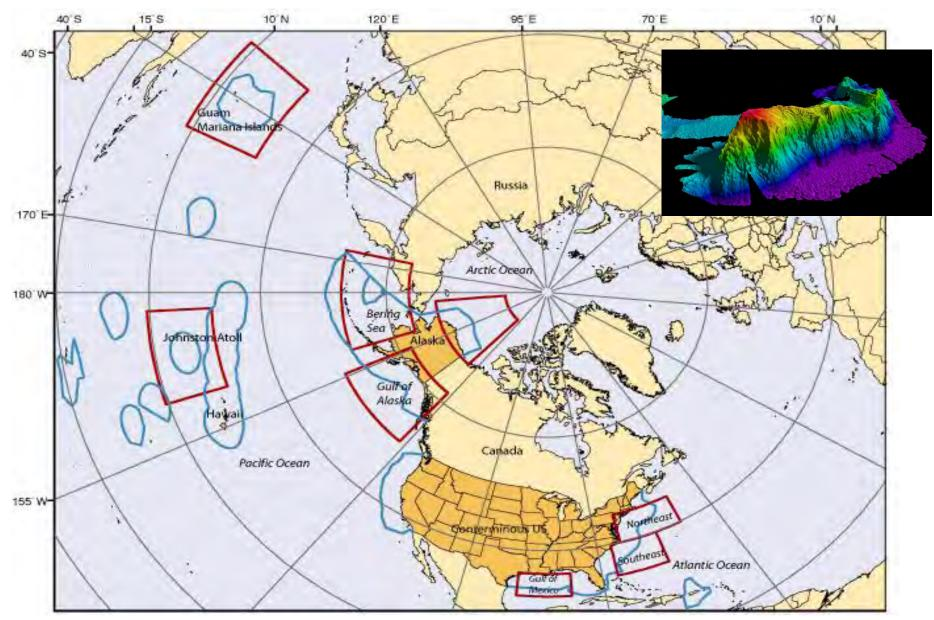
#### The U.S. EEZ

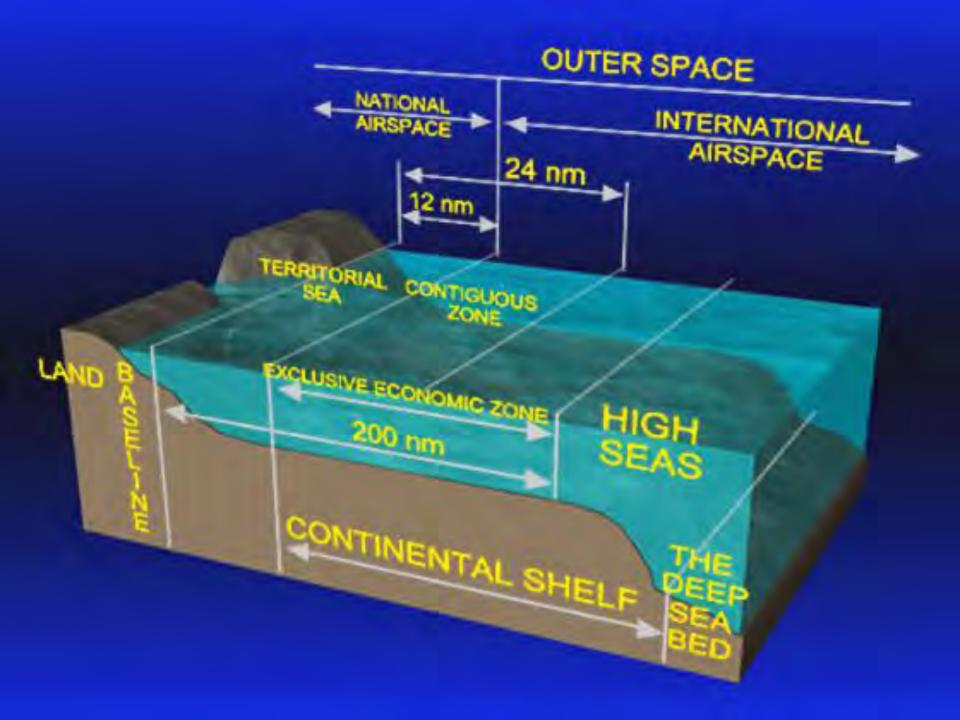


#### **Extended Continental Shelf**



#### **United States ECS**

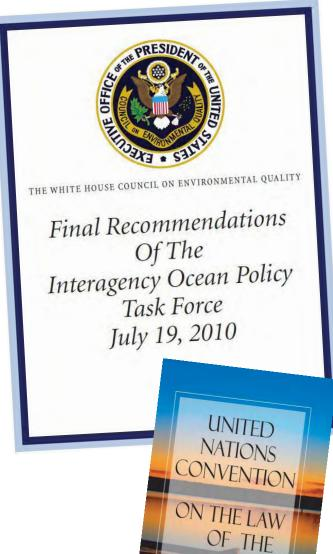




#### Pres. Proc. 5030 1983



## U.S. Oceans Policy



SEA

#### <u>Authorities</u>

- 1. UNCLOS
- 2. NSPD-66 (U.S. Arctic Region Policy)
- 3. PDD-32 (Freedom of
  - Navigation)
- 4. Executive Order:
  - Stewardship of the Ocean, Our Coasts, and the Great Lakes

## **9 National Priority Objectives**

- 1. Ecosystem-Based
- 2. Coastal and Marine Spatial Planning
- 3. Increase knowledge to continually
- 4. Better coordinate and support Federal, State, tribal, local
- 5. Adapt to climate change/acidification

- 6. Ecosystem Protection
- 7. Water Quality
- 8. Changing Arctic
- 9. Observations,

Mapping, and Infrastructure

### National Ocean Council

- The Secretaries of: State, Defense, the Interior, Agriculture, Health and Human Services, Commerce, Labor, Transportation, Energy, and Homeland Security
- The Administrators of: the Environmental Protection Agency (EPA) and the National Aeronautics and Space Administration (NASA)
- Chair, Council on Environmental Quality (CEQ)
- Chairman, Joint Chiefs of Staff (CJCS)

## National Ocean Council

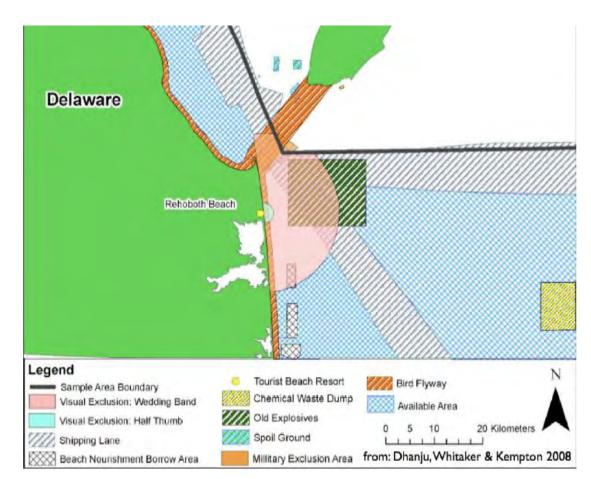
#### **Steering Committee**

Ocean Resource Management Interagency Policy Committee (ORM-IPC)

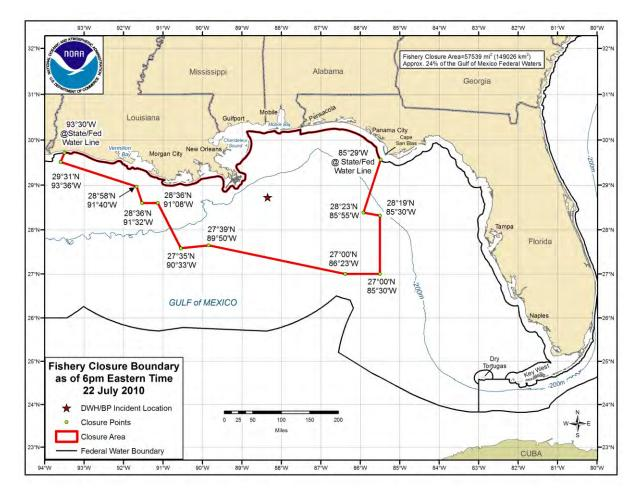
Governance Coordinating Committee Ocean Science and Technology Interagency Policy Committee (OST-IPC)

## Coastal and Marine Spatial Planning (CMSP)

- Comprehensive,
- Adaptive
- Integrated
- Ecosystem-based
- Transparent
- Public policy process for how areas can be used sustainably
- Economic,
   ecological, and
   social bonefits



## Coastal and Marine Spatial Planning (CMSP)



### Dueling "Due Regards"

#### Article 58

In the EEZ, states
shall have due
regard for the
rights and duties
of the coastal
state

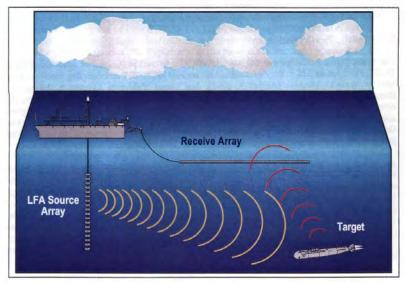
#### Article 56

 Coastal states shall have due regard for the rights and duties of other states in the EEZ

#### "Due regard" ≠ substantive right

# "other internationally lawful uses of the sea"

- Article 58(1) *facilitates* rather than limits military activities
- UNCLOS: Freedoms of movement and communication included activities that were ancillary to the exercise of freedoms
  - Military exercises and activities
  - Space-related missions
  - Intelligence, law enforcement, national security

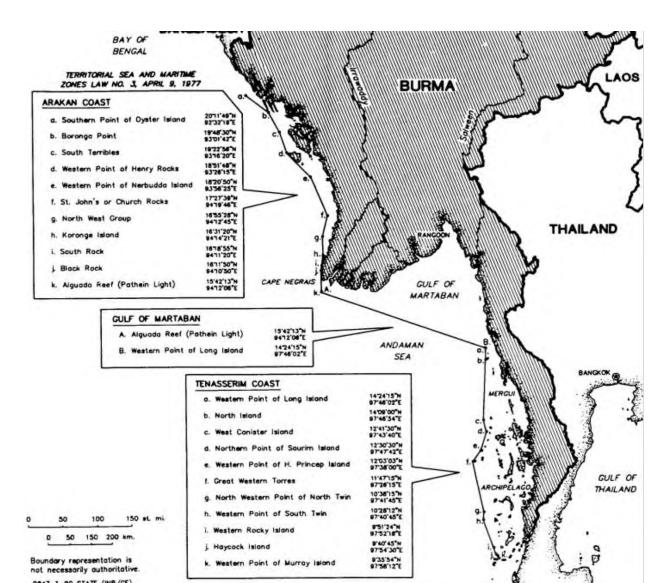


#### **Excessive Maritime Claims**



## ミャンマー

- Improperly drawn zones:
  - Unrecognize
     d historic
     waters
  - Improperly drawn baselines
  - Territorial
     Sea Claims
     >12 nm
  - Security zones



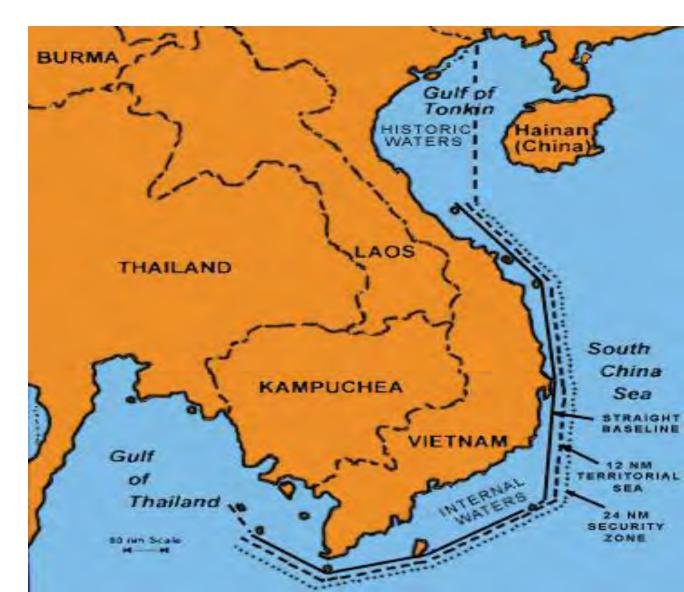
## ベトナム

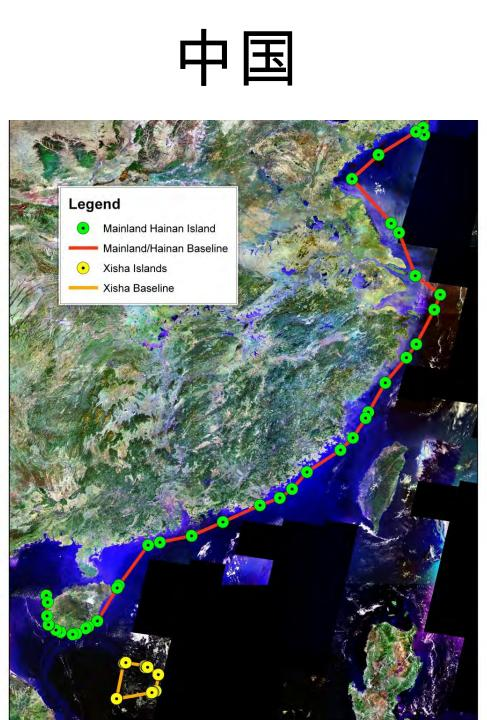
Straight Baselines

Historic Bay Claim

Security Zone

Prior Permission to enter TS/CZ

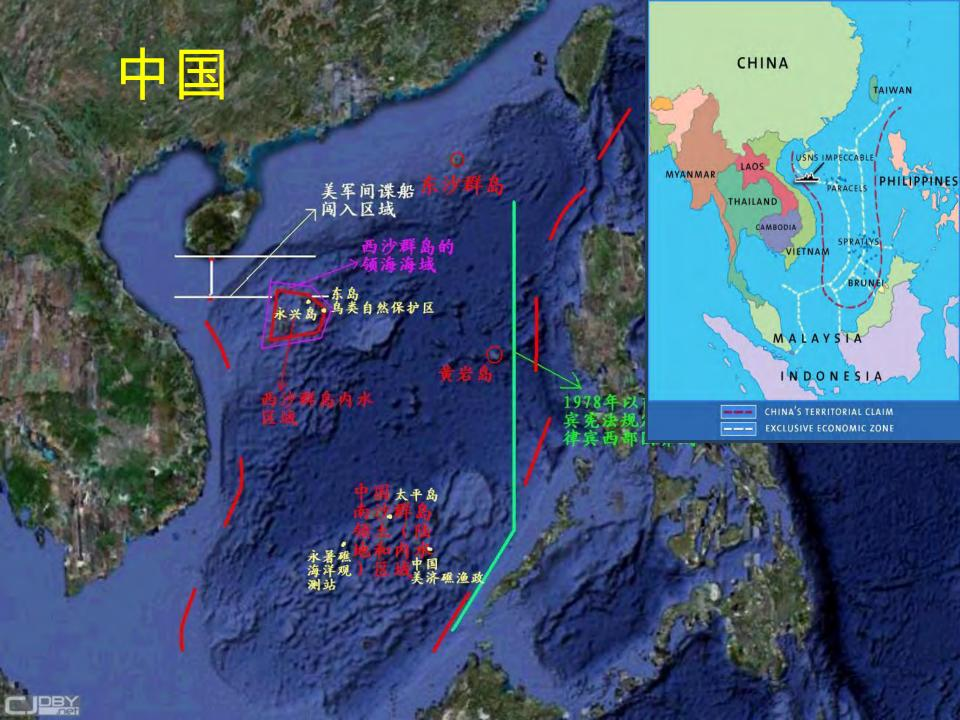






#### **DIME approach**







中[	
----	--

- Anti-access/Area Denial
- First & Second Island Chains
- The Three Warfares (种 战法)
  - Psychological warfare
  - -Media warfare
  - Legal warfare

#### **Goals of FON Program**

- State practice - "Persistent objector" - Illegitimate precedent **Encourage compliance** - Maintain a record

## ありがとうさるいました。